

Our Reference: VA101-329/3-A.01 Continuity Nbr.: VA08-00390

February 29, 2008

Mr. Cam Grundstrom VP Operations Copper Fox Metals Inc. (Calgary) 650-340 12 Ave. S. W. Calgary, Alberta T2R 1L5

Dear Cam,

Re: Schaft Creek - Conceptual TSF Site Options Study

Further to our recent discussions we present herein, the details of the conceptual level options study carried out for the previously identified tailings storage facilities for the Schaft Creek project.

1. Introduction

During the scoping stage of the project, undertaken by others, three potential tailings storage facility (TSF) sites referred to as Options A, B and C, were identified, as shown on Figure 1.

In late 2007 a study comprising a pre-feasibility level geotechnical assessment of the three sites was undertaken by DST Consulting Engineers (DST). The results of this work were presented in a draft report entitled, *Pre-Feasibility of Tailings Dam Options, Schaft Creek Project, British Columbia, DST, January 22, 2008.* The conclusion of this work was that from a geotechnical point of view, at the pre-feasibility stage of assessment, Option A was the preferred TSF site with Option B a close second.

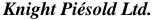
In early 2008 a geo-hazards assessment of the three sites was undertaken by BGC Engineering Inc. with the aim of identifying the most favourable TSF with respect to geo-hazards. This report concluded that from the point of view of geo-hazards the Option A site was preferred.

As part of the pre-feasibility design of the tailings management components of the project, Knight Piésold undertook a conceptual level assessment of the three previously identified options and in the process developed a number of other alternatives. Details and results of this work are presented in the following sections.

2. Design Parameters and Assumptions

Design parameters and assumptions for the options study were as follows:

- Total storage 1,000,000,000 tonnes;
- Daily throughput 100,000 tonnes;
- Starter facility sized for two years tailings production;
- Average tailings in-situ dry density 1.4 t/m³; and
- Stage storage/filling curves based on horizontal filling with no allowance for freeboard and/or storm water storage.



Suite 1400 750 West Pender Street Vancouver, British Columbia Canada V6C 2T8

Telephone: 604.685.0543 Facsimile: 604.685.0147

Email: vancouver@knightpiesold.com





3. Methodology

The options study was based on a conceptual level comparison of the various sites, with respect to the following criteria:

- Capital cost of starter facility the costs of major capital items associated with the starter facility
 for each option were estimated using global unit rates for embankment construction, tailings
 delivery and water reclaim pipelines systems, surface water drainage diversions, access and haul
 roads;
- Ongoing construction costs the cost of ongoing embankment raising, road construction and pipeline installation were assessed and compared;
- Water management considerations the options were compared on the basis of catchment area and topography;
- Operational considerations these included elevation of the facility relative to the mill, distance to the facility from the mill, ease of operation; and
- Geo-hazard potential.

Cost estimates were developed by estimating quantities for major components of the facilities such as embankment fill, tailings delivery and water reclaim pipelines systems, surface water drainage diversions, access and haul and applying global unit rates to these quantities. It is important to note that the comparative cost estimates are meant only to provide a basis for comparison of the various options and are not intended to represent actual development costs as they omit a number of important items that are common to all options (eg. seepage control systems, foundation treatment, electrical systems, EPCM costs, etc.).

4. Selected Options

Original Options

The original three options identified in the scoping study and shown on Figure 1 are as follows:

Option A – Option A is located in the Skeeter Lake valley, immediately to the east of Mt LaCasse. The TSF would comprise a cross valley type impoundment, with a main northern embankment located some 12 km north of the open pit and a smaller southern embankment located seven km north of the pit. A large saddle dam would also be required to the southwest of the main embankment.

Option B – Option B is located in the Hickman Creek valley, immediately to the south of the open pit. The TSF would comprise a cross valley type impoundment, formed by the construction of an embankment across the valley, some two km south of the pit.

Option C – Option C is located in the Mt. Houle valley some ten km north west of the pit. The TSF would comprise a cross valley type impoundment, formed by the construction of an embankment across the valley, upstream of its confluence with Schaft Creek.

Alternatives

The geotechnical investigations undertaken by DST in 2007 indicate that the three sites are underlain by bedrock and dense sand and gravel deposits of varying thickness. Limited low permeability material was



encountered during the investigation. For the purposes of this option study, it has therefore been assumed, that confining embankments will be constructed primarily from run of mine waste.

Option B is located close to the open pit and waste for embankment construction at this site can be provided relatively inexpensively. Option A however, is located much further from the pit, in particular the northern embankment, which is some 12 km from the pit on a direct line. The northern embankment contains the greatest volume of fill; consequently unit haulage costs for this option are considerably greater than for Option B. An alternative arrangement was therefore developed for the Option A valley site. This Option referred to as **Option A1** comprises a cross valley impoundment translated some two to three km southwards, closer the pit. The facility still comprises northern and southern dams, however, the southern embankment is the largest embankment for this option thus resulting in significant cost savings.

A second variation on the Option A site was considered, referred to **Option Aa**. For this option an initial starter embankment is constructed upstream of the Option A southern embankment location. Being some five km closer to the pit than the original Option A starter embankment (north embankment) the cost of constructing this starter is considerably lower. In addition, a much shorter length of tailings delivery and water reclaim pipeline is required for the starter facility and haul road construction is reduced. These changes significantly reduce the cost of this option relative to the original Option A. Thereafter, embankments are constructed at the same locations as for the original Option A and thus the overall cost of development is relatively unchanged although significant costs associated with the development of the starter facility are deferred until later years once the mine is operational.

The initial comparison study for Options A, B and C indicated that Option C was the least preferred option on almost all points of comparison and therefore no variations to Option C were considered.

5. Options Assessment

Option A

For Option A the total embankment volume required to store 1,000 Mt of tailings is small when compared with the other options, indicating good storage efficiency for the site. However, as discussed the long haul distance to the northern embankments results in relatively high construction costs using waste rock.

Surface water management would be easier for this valley relative to Options B and C, as it has the smallest contributing catchment area and lies entirely within one watershed. It also has the smallest glacier fraction. In addition the more gentle topography of the valley makes it more amenable to the construction of effective water diversion and water management structures.

Long tailings delivery pipelines would be required to reach the northern embankments. Reclaim water pipelines servicing the initial start-up pond, located at the north of the facility, and would also be relatively long at approximately 14 km. A tailings booster pump station would also likely be required to transport approximately 65% of the bulk tailings to the northern portion of the facility. However, the ultimate facility crest elevation would be some 200 m below the mill.

The BGC work concludes that geo-hazards potentially affecting Option A pose a lower risk than for Options B and C. The most significant observed hazard is evidence of deep-seated slumping on the east side of the impoundment above Skeeter Lake. BGC states that failure of this block corresponds with a return period in excess of 1/1000 years. The BGC report also suggests that sinkholes and karst terrain may underlie some areas of the impoundment basin and recommend further investigation of this. This aspect would need to be carefully addressed in the next design phase of the facility. For the purposes of



this study a contingency of USD 20 million has been made to allow for treatment of karst feature that might be encountered within the impoundment area.

The Option A layout is shown in Figure 2.

Option A1

For Option A1 the total embankment volume required to store 1,000 Mt of tailings is similar to that of Option A and considerably less than that required for the other options, indicating good storage efficiency for the site. Haul distances for the southern embankment are small making construction of this embankment cost effective, although the long haul distance to the northern embankment make the construction of this embankment expensive.

Surface water management at Option A1 would be similar to Option A, and relatively straightforward compared to Options B and C. The contributing catchment is relatively small, and the valley side slopes are reasonably gentle making diversions easier to construct and maintain.

Tailings and reclaim water pipeline lengths would be significantly shorter than for Option A, especially in the initial years. Assuming a plant site elevation of 1150 m, some 200 m above the ultimate facility level, tailings delivery would be by gravity to a large portion of the facility, with a booster pump station needed for approximately 35% of the tailings to reach the north embankment.

Geo-hazards are the same as Option A.

The Option A1 layout is shown in Figure 3.

Option Aa

Option A1 poses an environmental permitting challenge, which it is understood from Copper Fox Limited, the other options do not. This is related to the reach of the creek between the Option A south embankment and the Option A1 south embankment which is understood to be fish bearing. Shifting the facility southwards, results in the incorporation of this area into the TSF (i.e. the area is included in the Option A1 TSF area but not in the Option A TSF area). It is not known at this stage how significant this factor may be in the permitting process. In the event that this factor results in significant permitting issues or delays, an alternative TSF arrangement was developed around the original Option A. This option, referred to as Option Aa, ultimately occupies the same footprint as Option A. However a temporary starter embankment would be constructed within the basin area of the ultimate facility, between the site of the northern and southern embankments. This temporary starter embankment would be similar in size to that for the Option A starter but would be much closer the pit and therefore significantly less costly. The tailings and reclaim water pipeline lengths required for the starter facility would also be considerably less than those required for Option A. These changes would result in significant cost savings for the development of the starter facility, although ultimately the total costs for the development of the entire facility would be similar to those for Option A.

The Option Aa layout is shown in Figure 4.



Option B

This option requires the largest and highest embankment of the options considered. However, the proximity of the embankment to the pit results in relatively low fill placement costs and cost-effective embankment construction.

From a water management perspective, the Option B site has the largest catchment area – which includes a significant glacier fraction – and would therefore require the most significant water management structures of the three principal sites. In addition the valley side slopes are very steep making the construction and maintenance of effective surface water diversions above the impoundment very difficult and expensive. An emergency spillway would be required during operations for the safe discharge of the Probable Maximum Flood. This could substantially add to the initial and ongoing costs, as well as pose a significant environmental control challenge.

Although the distance from the potential plant site is relatively short, the ultimate tailings facility crest level would be some 200 m above that of the proposed plant, necessitating a large tailings pump station and high-pressure tailings delivery pipe-works, resulting in increased operating costs.

The BGC work indicates that the Option B site is susceptible to a number of geo-hazards - due to the steep slopes and large glacier fraction above the facility - including snow avalanches, rock falls, debris flows, and proglacial lake outbreak flooding. These geo-hazards could negatively impact diversion works, tailings delivery and reclaim pipelines, and freeboard requirements. In terms of geo-hazard terms, BGC considers that the site is less favourable that Option A and similar to Option C.

The Option B layout is shown in Figure 5.

Option C

The embankment required for this option is similar to that required for Option B in terms of height and fill volume, although the considerable haul distance from the pit results in relatively high fill placement costs and expensive embankment construction. Of particular note is the fact that Option C is located on the western side of the Schaft Creek main strem and would therefore require the construction of a major river crossing, the cost of which has not been included in this comparison.

From a water management perspective, the Option C site has a catchment area between that of the other two principal options. Like the Option B site, the catchment area includes a significant glacier fraction and valley side slopes that are typically very steep. The construction and maintenance of water management structures would therefore be difficult and expensive.

The distance to the mill is significant at around 13 km and the ultimate tailings facility crest level would be some 200 m above that of the proposed plant, necessitating a large tailings pump station and high-pressure tailings delivery pipe-works, and resulting in increased operating costs.

The BGC work indicates that the Option C site is susceptible to a number of geo-hazards - due to the steep slopes and large glacier fraction above the facility - including snow avalanches, rock falls, debris flows. These geo-hazards could negatively impact diversion works, tailings delivery and reclaim pipelines, and freeboard requirements. In terms of geo-hazards, BGC considers that the site is less favourable that Option A and similar to Option B.



6. Comparison

Principal quantities were estimated for each of the options considered and using global unit rates for embankment construction, comparative cost estimates for each option were determined. These costs which are intended to allow a relative comparison of the options only are presented in Tables 1 to 8 and summarised in Table 9 and on Figure 6. For potentially favourable options entailing construction of embankments at some distance from the pit (Options A, A1 and Aa), alternative cost estimates were developed assuming that these remote embankments were constructed with cycloned sand rather than mine waste rock. This resulted in significant comparative cost advantages for those options as seen from Table 9.

The other major criteria adopted for the options study are summarised in Table 10.

7. Conclusion

From the foregoing comparison it is evident that Option C is the least preferred Option on almost all points of comparison.

Option B has the advantage of being located close to the pit and thus having the lowest embankment construction costs. However, the site has the largest external catchment area of all site considered and water management at the site would pose very significant technical and operating challenges. The design of a water management system for this facility lie outside the scope of this report and the costs included in the cost comparison for this component of the works are considered to be a lower bound estimate which has the potential to increase significantly. In addition it is likely that the maintenance of such a system would entail significant ongoing maintenance costs throughout the life of the mine. The water management issues associated with Option B should not be underestimated and these together with the higher geo-hazard rating of the site pose a considerable technical risk for this site.

Option A has the smallest catchment area, the least geo-hazards and overall the lowest development cost over the design life of the mine. Although the issue of karst terrain beneath part of the impoundment still needs to be investigated, at this stage, Option A is considered to the offer the preferred option for the location of a 1,000 million tonne TSF at Schaft Creek.

Option A1 offers significant cost savings over Option A. Although the issue of fish habitat at the southern end of the facility may pose some permitting issues, it is considered that the savings associated with this option would be considerably more than costs incurred in compensating for the loss of this habitat.

Option Aa is broadly similar to Option A in all respects other than the starter facility arrangement, which allows for a significant reduction in the initial capital cost for development.

On the basis of this options study and using the data currently available, it is our opinion that Option A1 is the preferred option, followed by Option Aa, then Option A and then Option B.

Knight Piésold

We trust that this conceptual exercise provides some direction on how to move forward with future studies, and welcome your feedback. We are looking forward to continuing to work with Copper Fox and the other supporting consultants to develop a successful pre-feasibility project design. Please let us know if you have any questions or comments.

Yours sincerely,

KNIGHT PIÉSOLD LTD.

Daniel Friedman Project Engineer Dermot Claffey, CP.Eng Specialist Engineer

Ken Brouwer, P.Eng. Managing Director

Enclosed:

Table 1	Rev 0	Comparative Capital Cost Estimate – Option A (Mine Waste)
Table 2	Rev 0	Comparative Capital Cost Estimate - Option B (Mine Waste)
Table 3	Rev 0	Comparative Capital Cost Estimate - Option C (Mine Waste)
Table 4	Rev 0	Comparative Capital Cost Estimate – Option A1 (Mine Waste)
Table 5	Rev 0	Comparative Capital Cost Estimate - Option Aa (Mine Waste)
Table 6	Rev 0	Comparative Capital Cost Estimate - Option A (Cyclone Sand)
Table 7	Rev 0	Comparative Capital Cost Estimate - Option A1 (Cyclone Sand)
Table 8	Rev 0	Comparative Capital Cost Estimate – Option Aa (Cyclone Sand)
Table 9	Rev 0	Comparative Capital Cost Estimates – Summary
Table 10	Rev 0	Preliminary Options Comparison
Figure 1	Rev 0	Tailings Storage Facility Options – General Arrangement
Figure 2	Rev B	Tailings Storage Facility Option A
Figure 3	Rev A	Tailings Storage Facility Option A1
Figure 4	Rev B	Tailings Storage Facility Option Aa
Figure 5	Rev B	Tailings Storage Facility Option B
Figure 6	Rev 0	Comparative Capital Cost Estimates - Summary

Shane Uren (shane Uren (shane.uren@copperfoxmetals.com)

dmc/df

CC:



COPPER FOX METALS INC. SCHAFT CREEK

TAILINGS STORAGE FACILITIES COMPARATIVE CAPITAL COST ESTIMATES - OPTION A (MINE WASTE)

Print Feb/29/08 11:42:47

Rev'd Feb/19/2008

	1003291031A Data\Cost Estimates\Cost Estimates Summary_r0.xls TSF Options CapEx							Ong		
Item Number	Description	Unit		Rate	Quantity		Cost	Quantity		Cost
1 E	EARTHWORKS									
1.1	Clearing and Grubbing	ha	\$	4,000	450	\$	1,800,000	470	\$	1,880,000
1.2 T	Topsoil Stripping	m^3	\$	3.00	675,000	\$	2,025,000	705,000	\$	2,115,000
1.3 A	Allowance for Treatment of Karstic Terrain	LS	\$	20,000,000	1	\$	20,000,000		\$	-
1.4 E	Embankment Construction									
а	Starter - North Embankment: Local Borrow	m^3	\$	6.00	2,150,000	\$	12,900,000		\$	-
b	Ongoing - North Embankment: Mine Waste	m^3	\$	6.80		\$	-	21,525,000	\$	146,370,000
С	Ongoing - South Embankment: Mine Waste	m ³	\$	3.44		\$	-	2,450,000	\$	8,428,000
1.5 H	Haul Roads	m	\$	1,000	8,600	\$	8,600,000	8,400	\$	8,400,000
					Subtotal	\$	45,325,000	Subtotal	\$	167,193,000

2	SURFACE WATER DIVERSIONS						
2.1	Surface Water Management Structures	m	\$ 100	13,700	\$ 1,370,000		\$ -
2.2	Diversion Structure	LS	\$ 1,500,000		\$ -		\$ -
				Subtotal	\$ 1,370,000	Subtotal	\$ -
			-				

3	TAILINGS DISTRIBUTION AND RECLAIM WATER SYSTEMS						
3.1	Tailings System						
а	Low Pressure Tailings Pipeline	m	\$ 2,000	18,800	\$ 37,600,000		\$ -
b	High Pressure Tailings Pipeline	m	\$ 3,000	200	\$ 600,000		\$ -
C	Tailings Pump Station	LS	\$ 10,000,000	1	\$ 10,000,000		\$ -
3.3	Reclaim Water System						
а	Low Pressure Reclaim System	m	\$ 750	13,500	\$ 10,125,000		\$ -
b	High Pressure Reclaim System	m	\$ 1,500	400	\$ 600,000		\$ -
				Subtotal	\$ 58,925,000	Subtotal	\$ -

TOTAL including 50% Contingency	\$ 158,430,000	\$ 250,789,500



COPPER FOX METALS INC. SCHAFT CREEK

TAILINGS STORAGE FACILITIES COMPARATIVE CAPITAL COST ESTIMATES - OPTION B (MINE WASTE)

Print Feb/29/08 11:42:47

				_					ŗ	Rev'd Feb/19/2008						
M:\1\01\00329\03\A	\\Data\Cost Estimates\\[Cost Estimates Summary_r0.xls]TSF Options CapEx				Sta	arter		Ong	going							
Item Number	Description	Unit		Rate	Quantity	Cost		Cost		Cost		Cost		Quantity		Cost
1	EARTHWORKS								Ī							
1.1	Clearing and Grubbing	ha	\$	4,000	270	\$	1,080,000	730	\$	2,920,000						
1.2	Topsoil Stripping	m ³	\$	3.00	405,000	\$	1,215,000	1,095,000	\$	3,285,000						
1.3	Embankment Construction															
а	Starter: Mine Waste	m ³	\$	1.60	4,429,000	\$	7,086,000		\$	-						
b	Ongoing: Mine Waste	m ³	\$	1.60		\$	-	42,000,000	\$	67,200,000						
1.4	Haul Roads	m	\$	1,000	5,000	\$	5,000,000		\$	-						
					Subtotal	\$	14,381,000	Subtotal	\$	73,405,000						
				•												
2	SURFACE WATER DIVERSIONS															
2.1	Surface Water Management Structures	m	\$	750	25,000	\$	18,750,000		\$	-						
22	Diversion Structure	LS	2	2 000 000	1	\$	2 000 000		2	_						

2	SURFACE WATER DIVERSIONS						
2.1	Surface Water Management Structures	m	\$ 750	25,000	\$ 18,750,000		\$ -
2.2	Diversion Structure	LS	\$ 2,000,000	1	\$ 2,000,000		\$ -
2.4	Emergency Spillway	LS	\$ 500,000	1	\$ 500,000	5	\$ 2,500,000
				Subtotal	\$ 21,250,000	Subtotal	\$ 2,500,000

3	TAILINGS DISTRIBUTION AND RECLAIM WATER SYSTEMS						
3.1	Tailings System						
;	a Low Pressure Tailings Pipeline	m	\$ 2,000	500	\$ 1,000,000	3,000	\$ 6,000,000
1	High Pressure Tailings Pipeline	m	\$ 3,000	3,000	\$ 9,000,000		\$ -
	Tailings Pump Station	LS	\$ 12,500,000	1	\$ 12,500,000		\$ -
3.2	Reclaim Water System						
;	Low Pressure Reclaim System	m	\$ 750	6,300	\$ 4,725,000		\$ -
1	High Pressure Reclaim System	m	\$ 1,500	0	\$ -		\$ -
			 _	Subtotal	\$ 27,225,000	Subtotal	\$ 6,000,000

	TOTAL including 50% Contingency	\$ 94,284,000		\$	122,857,500
--	---------------------------------	---------------	--	----	-------------



COPPER FOX METALS INC. SCHAFT CREEK

TAILINGS STORAGE FACILITIES COMPARATIVE CAPITAL COST ESTIMATES - OPTION C (MINE WASTE)

Print Feb/29/08 11:42:47

Rev'd Feb/19/2008

M:\1\01\00329\03\A	\Data\Cost Estimates\[Cost Estimates Summary_r0.xls]TSF Options CapEx			Sta		Ongoing									
Item Number	Description	Unit	Rate	Quantity	Cost		Cost		Cost		Cost		Quantity	Quantity C	
1	EARTHWORKS														
1.1	Clearing and Grubbing	ha	\$ 4,000	200	\$	800,000	715	\$	2,860,000						
1.2	Topsoil Stripping	m ³	\$ 3.00	300,000	\$	900,000	1,072,500	\$	3,218,000						
1.3	Embankment Construction														
а	Starter: Mine Waste	m^3	\$ 4.80	4,562,000	\$	21,898,000		\$	-						
b	Ongoing: Mine Waste	m ³	\$ 4.80		\$	-	36,643,000	\$	175,886,000						
1.4	Haul Roads	m	\$ 1,000	12,000	\$	12,000,000		\$	-						
				Subtotal	\$	35,598,000	Subtotal	\$	181,964,000						

2	SURFACE WATER DIVERSIONS						
2.1	Surface Water Management Structures	m	\$ 750	10,700	\$ 8,025,000		\$ -
2.3	Diversion Structure	LS	\$ 1,500,000	1	\$ 1,500,000		\$ -
				Subtotal	\$ 9,525,000	Subtotal	\$ -

3	TAILINGS DISTRIBUTION AND RECLAIM WATER SYSTEMS						
3.1	Tailings System	km					
а	Low Pressure Tailings Pipeline	m	\$ 2,000	15,000	\$ 30,000,000		\$ -
b	High Pressure Tailings Pipeline	m	\$ 3,000	1,000	\$ 3,000,000		\$ -
С	Tailings Pump Station	LS	\$ 12,500,000	1	\$ 12,500,000		\$ -
3.2	Reclaim Water System						
а	Low Pressure Reclaim System	m	\$ 750	16,000	\$ 12,000,000		\$ -
b	High Pressure Reclaim System	m	\$ 1,500	0	\$ -		\$ -
				Subtotal	\$ 57,500,000	Subtotal	\$ -

TOTAL including 50% Contingency	\$ 153,934,500	\$ 272,946,000



COPPER FOX METALS INC. SCHAFT CREEK

TAILINGS STORAGE FACILITIES COMPARATIVE CAPITAL COST ESTIMATES - OPTION A1 (MINE WASTE)

Print Feb/29/08 11:42:47

Rev'd Feb/19/2008

M:\1\01\00329\03\A	\\Data\Cost Estimates\[Cost Estimates Summary_r0.xls]TSF Options CapEx			Sta	rter		Ong	going	
Item Number	Description	Unit	Rate	Quantity		Cost	Quantity		Cost
1	EARTHWORKS								
1.1	Clearing and Grubbing	ha	\$ 4,000	300	\$	1,200,000	980	\$	3,920,000
1.2	Topsoil Stripping	m^3	\$ 3.00	450,000	\$	1,350,000	1,470,000	\$	4,410,000
1.3	Allowance for Treatment of Karstic Terrain	LS	\$ 20,000,000	1	\$	20,000,000	0	\$	-
1.4	Embankment Construction								
а	Starter - South Embankment: Mine Waste	m ³	\$ 2.12	2,458,000	\$	5,211,000		\$	-
b	Ongoing - North Embankment: Mine Waste	m^3	\$ 5.32		\$	-	16,754,000	\$	89,131,000
С	Ongoing - South Embankment: Mine Waste	m ³	\$ 2.12		\$	-	10,371,000	\$	21,987,000
1.5	Haul Roads	m	\$ 1,000	5,300	\$	5,300,000	8,000	\$	8,000,000
				Subtotal	\$	33,061,000	Subtotal	\$	127,448,000

2	SURFACE WATER DIVERSIONS						
2.1	Surface Water Management Structures	m	\$ 100	7,500	\$ 750,000	10,600	\$ 1,060,000
2.2	Diversion Structure	LS	\$ 1,500,000		\$ -		\$ -
				Subtotal	\$ 750,000	Subtotal	\$ 1,060,000
3	TAILINGS DISTRIBUTION AND RECLAIM WATER SYSTEMS						
3.1	Tailings System						
a	Low Pressure Tailings Pipeline	m	\$ 2,000	5,700	\$ 11,400,000	9,600	\$ 19,200,000
t	High Pressure Tailings Pipeline	m	\$ 3,000	0	\$ -	150	\$ 450,000
(Tailings Pump Station	LS	\$ 5,000,000		\$ -	1	\$ 5,000,000
3.2	Reclaim Water System						
a	Low Pressure Reclaim System	m	\$ 750	6,000	\$ 4,500,000		\$ -
t	High Pressure Reclaim System	m	\$ 1,500	500	\$ 750.000		\$ -

TOTAL including 50% Contingency	\$ 75,691,500	\$ 229,737,000

Subtotal

\$

16,650,000

Subtotal

\$

24,650,000



COPPER FOX METALS INC. SCHAFT CREEK

TAILINGS STORAGE FACILITIES COMPARATIVE CAPITAL COST ESTIMATES - OPTION Aa (MINE WASTE)

Print Feb/29/08 11:42:47

1:\1\01\00329\03\	\A\Data\Cost Estimates\[Cost Estimates Summary_r0.xls]TSF Options CapEx				St	arter		On	going	
tem Number	Description	Unit		Rate	Quantity		Cost	Quantity		Cost
1	EARTHWORKS									
1.1	Clearing and Grubbing	ha	\$	4,000	300	\$	1,200,000	620	\$	2,480,0
1.2	Topsoil Stripping	m ³	\$	3.00	450,000	\$	1,350,000	930,000	\$	2,790,0
1.3	Allowance for Treatment of Karstic Terrain	LS	\$	20,000,000	1	\$	20,000,000		\$	
1.4	Embankment Construction									
а	Starter - Central Embankment: Mine Waste	m ³	\$	4.40	3,500,000	\$	15,400,000		\$	
b	Starter - North Embankment: Local Borrow	m ³	\$	6.00		\$	-	2,150,000	\$	12,900,
C	Ongoing - North Embankment: Mine Waste	m ³	\$	6.80		\$	-	21,525,000	\$	146,370,
C	Ongoing - South Embankment: Mine Waste	m ³	\$	3.44		\$	-	2,450,000	\$	8,428,
1.5	Haul Roads	m	\$	1,000	8,600	\$	8,600,000	8,400	\$	8,400,
					Subtotal	\$	46,550,000	Subtotal	\$	181,368,
				•						
2	SURFACE WATER DIVERSIONS									
2.1	Surface Water Management Structures	m	\$	100	3,200	\$	320,000	10,500	\$	1,050,
		***	-		0,200	Ψ	020,000	10,500	Ψ	1,000,
2.2	Diversion Structure	LS	\$	1,500,000	0,200	\$	-	10,300	\$	1,000,
2.2	Diversion Structure			1,500,000	Subtotal	-	320,000	Subtotal		1,050,
2.2	Diversion Structure			1,500,000	,	\$	-	,	\$	
3	Diversion Structure TAILINGS DISTRIBUTION AND RECLAIM WATER SYSTEMS			1,500,000	,	\$	-	,	\$	
				1,500,000	,	\$	-	,	\$	
3	TAILINGS DISTRIBUTION AND RECLAIM WATER SYSTEMS			1,500,000	,	\$	-	,	\$	1,050,
3	TAILINGS DISTRIBUTION AND RECLAIM WATER SYSTEMS Tailings System	LS	\$		Subtotal	\$	320,000	Subtotal	\$ \$	1,050 ,
3	TAILINGS DISTRIBUTION AND RECLAIM WATER SYSTEMS Tailings System Low Pressure Tailings Pipeline	LS	\$	2,000	Subtotal	\$ \$	320,000	Subtotal 9,400	\$ \$	1,050 , 18,800, 600,
3	TAILINGS DISTRIBUTION AND RECLAIM WATER SYSTEMS Tailings System a Low Pressure Tailings Pipeline b High Pressure Tailings Pipeline c Tailings Pump Station Reclaim Water System	LS m m	\$ \$	2,000 3,000 10,000,000	Subtotal	\$ \$ \$ \$ \$	320,000	Subtotal 9,400	\$ \$ \$ \$ \$ \$	1,050 , 18,800, 600,
3 3.1 a	TAILINGS DISTRIBUTION AND RECLAIM WATER SYSTEMS Tailings System Low Pressure Tailings Pipeline High Pressure Tailings Pipeline Tailings Pump Station	LS m m	\$ \$	2,000 3,000	Subtotal	\$ \$ \$ \$ \$	320,000	Subtotal 9,400	\$ \$ \$ \$ \$ \$	1,050, 18,800, 600, 10,000,
3 3.1 a	TAILINGS DISTRIBUTION AND RECLAIM WATER SYSTEMS Tailings System a Low Pressure Tailings Pipeline b High Pressure Tailings Pipeline c Tailings Pump Station Reclaim Water System	m m c	\$ \$ \$	2,000 3,000 10,000,000	Subtotal 11,500	\$ \$ \$ \$ \$ \$ \$	23,000,000	9,400 200 1	\$ \$ \$ \$ \$ \$ \$ \$ \$	

TOTAL including 50% Contingency	\$ 116,955,000	\$	319,977,000



COPPER FOX METALS INC. SCHAFT CREEK

TAILINGS STORAGE FACILITIES COMPARATIVE CAPITAL COST ESTIMATES - OPTION A (CYCLONE SAND)

Print Feb/29/08 11:42:47

Rev'd Feb/19/2008

11.101.1000201001	\A\Data\Cost Estimates\[Cost Estimates Summary_r0.xls]TSF Options CapEx				Sta	arter		On	going	
tem Number	r Description	Unit		Rate	Quantity		Cost	Quantity		Cost
1	EARTHWORKS									
1.1	Clearing and Grubbing	ha	\$	4,000	450	\$	1,800,000	470	\$	1,880,00
1.2	Topsoil Stripping	m ³	\$	3.00	675,000	\$	2,025,000	705,000	\$	2,115,00
1.3	Allowance for Treatment of Karstic Terrain	LS	\$	20,000,000	1	\$	20,000,000		\$	-
1.4	Embankment Construction									
ē	a Starter - North Embankment: Local Borrow	m ³	\$	6.00	2,150,000	\$	12,900,000		\$	-
t	b Ongoing - North Embankment: Cyclone Sand	m ³	\$	1.00		\$	-	21,525,000	\$	21,525,00
(C Ongoing - South Embankment: Mine Waste	m ³	\$	3.44		\$	-	2,450,000	\$	8,428,00
1.5	Haul Roads	m	\$	1,000	8,600	\$	8,600,000	8,400	\$	8,400,00
					Subtotal	\$	45,325,000	Subtotal	\$	42,348,00
2	SURFACE WATER DIVERSIONS									
2.1	Surface Water Management Structures	m	\$	100	13,700	\$	1,370,000		\$	-
2.2	Diversion Structure	LS	\$	1,500,000		\$	-		\$	-
2.2	Diversion Structure	LS	\$	1,500,000	Subtotal	\$ \$	1,370,000	Subtotal	\$	-
2.2	Diversion Structure	LS	\$	1,500,000	Subtotal		1,370,000	Subtotal	-	-
		LS	\$ 	1,500,000	Subtotal		1,370,000	Subtotal	-	-
3	TAILINGS DISTRIBUTION AND RECLAIM WATER SYSTEMS	LS	\$	1,500,000	Subtotal		1,370,000	Subtotal	-	-
	TAILINGS DISTRIBUTION AND RECLAIM WATER SYSTEMS Tailings System					\$		Subtotal	\$	-
3	TAILINGS DISTRIBUTION AND RECLAIM WATER SYSTEMS Tailings System Low Pressure Tailings Pipeline	m	\$	2,000	18,800	\$	37,600,000	Subtotal	\$	-
3	TAILINGS DISTRIBUTION AND RECLAIM WATER SYSTEMS Tailings System a Low Pressure Tailings Pipeline b High Pressure Tailings Pipeline	m m	\$	2,000	18,800 200	\$ \$	37,600,000 600,000	Subtotal	\$	
3 3.1 a b	TAILINGS DISTRIBUTION AND RECLAIM WATER SYSTEMS Tailings System a Low Pressure Tailings Pipeline b High Pressure Tailings Pipeline c Tailings Pump Station	m m LS	\$ \$	2,000 3,000 10,000,000	18,800	\$ \$ \$ \$	37,600,000 600,000 10,000,000	Subtotal	\$ \$ \$	-
3 3.1 a b	TAILINGS DISTRIBUTION AND RECLAIM WATER SYSTEMS Tailings System a Low Pressure Tailings Pipeline b High Pressure Tailings Pipeline c Tailings Pump Station Cyclone Sand Plant and Discharge Works	m m	\$	2,000	18,800 200 1	\$ \$	37,600,000 600,000	Subtotal	\$	
3 3.1 a b	TAILINGS DISTRIBUTION AND RECLAIM WATER SYSTEMS Tailings System Low Pressure Tailings Pipeline High Pressure Tailings Pipeline Tailings Pump Station Cyclone Sand Plant and Discharge Works Reclaim Water System	m m LS LS	\$ \$ \$	2,000 3,000 10,000,000 5,000,000	18,800 200 1 1	\$ \$ \$ \$ \$	37,600,000 600,000 10,000,000 5,000,000	Subtotal	\$ \$ \$ \$ \$ \$	
3 3.1 a b	TAILINGS DISTRIBUTION AND RECLAIM WATER SYSTEMS Tailings System a Low Pressure Tailings Pipeline b High Pressure Tailings Pipeline c Tailings Pump Station Cyclone Sand Plant and Discharge Works Reclaim Water System a Low Pressure Reclaim System	m m LS	\$ \$	2,000 3,000 10,000,000	18,800 200 1	\$ \$ \$ \$	37,600,000 600,000 10,000,000	Subtotal	\$ \$ \$	



COPPER FOX METALS INC. SCHAFT CREEK

TAILINGS STORAGE FACILITIES COMPARATIVE CAPITAL COST ESTIMATES - OPTION A1 (CYCLONE SAND)

Print Feb/29/08 11:42:47

:\1\01\00329\03\	\A\Data\Cost Estimates\[Cost Estimates Summary_r0.xls]TSF Options CapEx		_		Sta	arter		Ong	going	
tem Number	Description	Unit		Rate	Quantity		Cost	Quantity		Cost
1	EARTHWORKS		ĺ			Ì			Ì	
1.1	Clearing and Grubbing	ha	\$	4,000	300	\$	1,200,000	980	\$	3,920,00
1.2	Topsoil Stripping	m ³	\$	3.00	450,000	\$	1,350,000	1,470,000	\$	4,410,0
1.3	Allowance for Treatment of Karstic Terrain	LS	\$	20,000,000	1	\$	20,000,000		\$	-
1.4	Embankment Construction									
а	Starter - South Embankment: Mine Waste	m ³	\$	2.12	2,458,000	\$	5,211,000		\$	-
b	Starter - North Embankment: Local Borrow	m ³	\$	6.00		\$	-	750,000	\$	4,500,0
C	Ongoing - North Embankment: Cyclone Sand	m ³	\$	1.00		\$	-	16,004,000	\$	16,004,0
d	Ongoing - South Embankment: Mine Waste	m ³	\$	2.12		\$	-	10,371,000	\$	21,987,0
1.5	Haul Roads	m	\$	1,000	5,300	\$	5,300,000	8,000	\$	8,000,0
					Subtotal	\$	33,061,000	Subtotal	\$	58,821,0
				'•						
2	SURFACE WATER DIVERSIONS									
2.1	Surface Water Management Structures	m	\$	100	7,500	\$	750,000	10,600	\$	1,060,0
2.2	Diversion Structure	LS	\$	1,500,000		\$	-		\$	
					Subtotal	\$	750,000	Subtotal	\$	1,060,0
3	TAILINGS DISTRIBUTION AND RECLAIM WATER SYSTEMS									
3.1	Tailings System									
а	a Low Pressure Tailings Pipeline	m	\$	2,000	5,700	\$	11,400,000	9,600	\$	19,200,0
b	High Pressure Tailings Pipeline	m	\$	3,000		\$	-	150	\$	450,0
c	Tailings Pump Station	LS	\$	5,000,000		\$	-	1	\$	5,000,0
3.2	Cyclone Sand Plant and Discharge Works	LS	\$	5,000,000	1	\$	5,000,000		\$	
3.3	Reclaim Water System									
	a Low Pressure Reclaim System	m	\$	750	6,000	\$	4,500,000		\$	
	High Pressure Reclaim System	m	\$	1,500	500	\$	750,000		\$	
b										

TOTAL including 50% Contingency \$ 83,191,500 \$ 126,796,500



COPPER FOX METALS INC. SCHAFT CREEK

TAILINGS STORAGE FACILITIES COMPARATIVE CAPITAL COST ESTIMATES - OPTION Aa (CYCLONE SAND)

Print Feb/29/08 11:42:47

\$ 132,709,500

\$ 124,455,000

Rev'd Feb/19/2008

:\1\01\00329\03\4	A\Data\Cost Estimates\[Cost Estimates Summary_r0.xls]TSF Options CapEx				St	arter		On		
tem Number	Description	Unit		Rate	Quantity		Cost	Quantity		Cost
1	EARTHWORKS		Ì							
1.1	Clearing and Grubbing	ha	\$	4,000	300	\$	1,200,000	620	\$	2,480,00
1.2	Topsoil Stripping	m ³	\$	3.00	450,000	\$	1,350,000	930,000	\$	2,790,00
1.3	Allowance for Treatment of Karstic Terrain	LS	\$	20,000,000	1	\$	20,000,000		\$	-
1.3	Embankment Construction									
а	Starter - Central Embankment: Mine Waste	m ³	\$	4.40	3,500,000	\$	15,400,000		\$	-
b	Starter - North Embankment: Local Borrow	m ³	\$	6.00		\$	-	2,150,000	\$	12,900,00
С	Ongoing - North Embankment: Cyclone Sand	m ³	\$	1.00		\$	-	21,525,000	\$	21,525,00
d	Ongoing - South Embankment: Mine Waste	m ³	\$	3.44		\$	-	2,450,000	\$	8,428,00
1.4	Haul Roads	m	\$	1,000	8,600	\$	8,600,000	8,400	\$	8,400,00
					Subtotal	\$	46,550,000	Subtotal	\$	56,523,00
2	SURFACE WATER DIVERSIONS									
2.1	Surface Water Management Structures	m	\$	100	3,200	\$	320,000	10,500	\$	1,050,00
2.2	Diversion Structure	LS	\$	1,500,000		\$	-		\$	-
					Subtotal	\$	320,000	Subtotal	\$	1,050,00
						,				
3	TAILINGS DISTRIBUTION AND RECLAIM WATER SYSTEMS		1							
3.1	Tailings System									
а	Low Pressure Tailings Pipeline	m	\$	2,000	11,500	\$	23,000,000	9,400	\$	18,800,00
b	High Pressure Tailings Pipeline	m	\$	3,000		\$	-	200	\$	600,0
С	Tailings Pump Station	LS	\$	10,000,000		\$	-	1	\$	10,000,00
3.2	Cyclone Sand Plant and Discharge Works	LS	\$	5,000,000	1	\$	5,000,000		\$	
3.3	Reclaim Water System									
а	Low Pressure Reclaim System	m	\$	750	10,000	\$	7,500,000	2,000	\$	1,500,00
		m	\$	1,500	400	\$	600,000		\$	
b	High Pressure Reclaim System	111	Ψ	1,000			,		Ψ	

Rev 0 - Issued with Letter VA08-00390

TOTAL including 50% Contingency



COPPER FOX METALS INC. SCHAFT CREEK

TAILINGS STORAGE FACILITIES COMPARATIVE CAPITAL COST ESTIMATES - SUMMARY

Print Feb/29/08 11:44:40

M:\1\01\00329\03\A\Data\Cost Estimates\[Cost Estimates Summary_r0.xls]Summary

Item
Earthworks²

Surface Water Diversions

Tailings Distribution and Reclaim Water Systems³

										Rev'd Feb/19/2008
	Option A (C	yclo	ne Sand)	Option Aa (C	yclo	ne Sand)		ne Sand)		
Starter			Ongoing	Starter		Ongoing		Starter		Ongoing
\$	45,325,000	\$	42,348,000	\$ 46,550,000	\$	56,523,000	\$	33,061,000	\$	58,821,000
\$	1,370,000	\$	-	\$ 320,000	\$	1,050,000	\$	750,000	\$	1,060,000
\$	63,925,000	\$		\$ 36,100,000	\$	30,900,000	\$	21,650,000	\$	24,650,000

	TOTAL including 50% Contingency	\$ 165,930,000 \$	63,522,000 \$	124,455,000 \$	132,709,500 \$	83,191,500 \$	126,796,500
-	Grand Total for Life of Mine	\$	229,452,000	\$	257.164.500	\$	209.988.000

	Item		Option A (Mine Waste)					Option Aa (I	Mine	e Waste)		e Waste)		
				Starter		Ongoing		Starter		Ongoing		Starter		Ongoing
	1	Earthworks ²	\$	45,325,000	\$	167,193,000	\$	46,550,000	\$	181,368,000	\$	33,061,000	\$	127,448,000
	2	Surface Water Diversions	\$	1,370,000	\$		\$	320,000	\$	1,050,000	\$	750,000	\$	1,060,000
	3	Tailings Distribution and Reclaim Water Systems ³	\$	58,925,000	\$	-	\$	31,100,000	\$	30,900,000	\$	16,650,000	\$	24,650,000

TOTAL including 50% Contingency	\$ 158,430,000 \$	250,789,500 \$	116,955,000 \$	319,977,000 \$	75,691,500 \$	229,737,000
Grand Total for Life of Mine	\$	409.219.500	\$	436.932.000	\$	305,428,500

	Ongoing	Starter	Ongoing
1 Forthworks ² \$ 14.391.00			
1 Earthworks ² \$ 14,381,00	00 \$ 73,405,000	\$ 35,598,000	\$ 181,964,000
2 Surface Water Diversions \$ 21,250,00	00 \$ 2,500,000	\$ 9,525,000	\$ -
3 Tailings Distribution and Reclaim Water Systems ³ \$ 27,225,00	00 \$ 6,000,000	\$ 57,500,000	\$ -

TOTAL including 50% Contingency		94,284,000 \$	122,857,500 \$	153,934,500 \$	272,946,000
Grand Total for Life of Mine		\$	217,141,500	\$	426,880,500

Notes.

2

- 1. These cost estimates are comparative only and are not meant to represent actual project costs.
- 2. Mine waste haul costs assume a 2.5 km free-haul, \$0.40 per m³ per km haul cost, and a \$1.00 per m³ placement cost. Local borrow is at \$6.00 per m³, and cyclone sand placement and compaction is estimated at \$1.00 per m³.
- 3. Tailings delivery pipeline costs are estimated at \$ 2000 per metre and reclaim pipelines at \$750 per metre.
- 4. Detailed cost breakdowns, including unit rates, are available upon request.



COPPER FOX METALS INC. SCHAFT CREEK

TAILINGS STORAGE FACILITIES PRELIMINARY OPTIONS COMPARISON

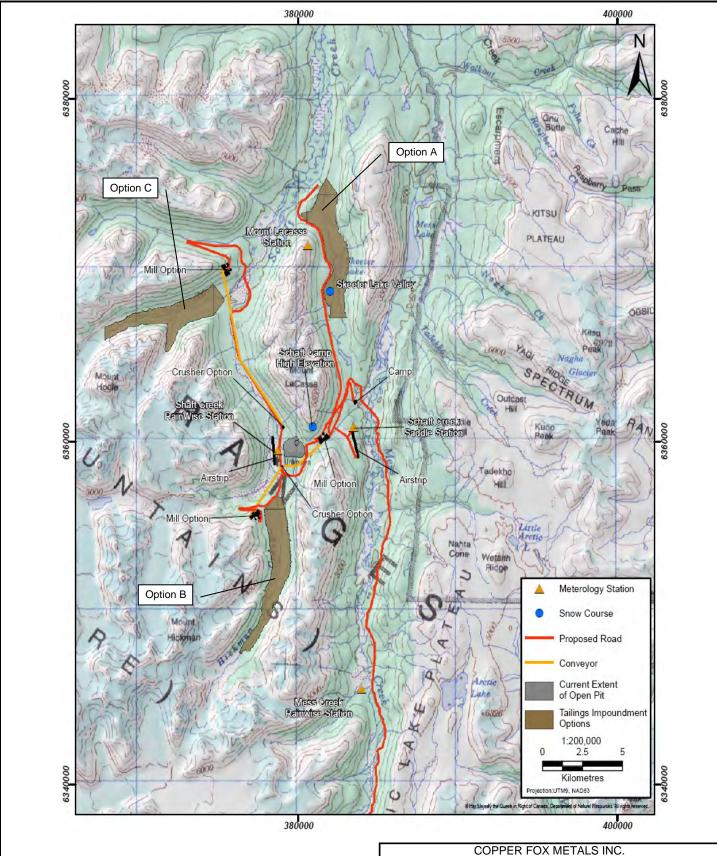
M:\1\01\00329\03\A\Data\[Summary Table Rev 0.xls]Table 10_r0

Print Feb/29/08 14:37:25 Rev'd Feb/28/2008

		TSF Option						
		A	Aa	A1	В	С		
ent	Dam Crest Elevation for 74 Mt (masl)	835	890	890	1015	900		
rter	Maximum Dam Height (m)	35	60	55	75	80		
Starter Embankment (2 Years)	Starter Dam Volume (Mm ³) ¹	2.2	3.5	2.5	4.4	4.562		
Ē,	Storage Efficiency ³	25:1	15:1	22:1	12:1	12:1		
ant	Dam Crest Elevation for 1000 Mt (masl)	930	930	940	1145	1015		
nate	Maximum Dam Height (m)	130	130	120	205	195		
Ultimate Embankment	Final Dam Volume (Mm ³) ²	24.0	26.1	24.0	42.0	36.6		
ᇤ	Storage Efficiency ³	27:1	24:1	27:1	15:1	17:1		
C	omparative Initial Capital Expenditure (Millions)	\$166	\$124	\$83	\$94	\$154		
Cor	mparative Ongoing Capital Expenditure (Millions)	\$64	\$133	\$127	\$123	\$273		
		Total Catchment Area = 36 km ²	Total Catchment Area = 36 km ²	Total Catchment Area = 47 km ²	Total Catchment Area = 86 km ²	Total Catchment Area = 58 km ²		
	Water Management	Good - relatively small catchment with relatively gentle side slopes. Efficient diversion is possible.	Good - relatively small catchment with relatively gentle side slopes. Efficient diversion is possible.	Good - relatively small catchment with relatively gentle side slopes. Efficient diversion is possible.	Very Poor - relatively large catchment with steep side slopes and large glacier fraction. Efficient diversion would be difficult to achieve and maintain. River diversion works required.	Poor - relatively large catchment with steep side slopes and large glacier fraction. Efficient diversion would be difficult to achieve and maintain.		
	Operational Considerations	Far from mill and mine. Long haul distances for embankment construction with mine waste and long tailings delivery and reclaim water pipelines. Tailings booster pump station required at start of operations. Gravity drainage of tailings pipeline to TSF possible in an emergency.	Far from mill and mine. Long haul distances for embankment construction with mine waste and long tailings delivery and reclaim water pipelines. Tailings booster pump station not required at start of operations. Starter embankment is closer to mine than A. Gravity drainage of tailings pipeline to TSF possible in an emergency.	Far from mill and mine, but closer than A and Aa. Long haul distances for north embankment construction with mine waste. Some tailings delivery and reclaim water pipelines can be deferred to after start-up. Tailings booster pump station not required at start of operations. Starter embankment is closer to mine than A and Aa. Gravity drainage of tailings pipeline to TSF possible in an emergency.	Close to mill and mine. Short haul distance for embankment construction with mine waste. Long, high-pressure tailings pipeline. Gravity return of reclaim water. Large, high-head tailings pump station required at start of operations. Gravity drainage of tailings pipeline back to mill in an emergency, requires a large dump pond.	Far from mill and mine. long haul distance across Schaft Creek for embankment construction with mine waste. Long, high-pressure tailings pipeline across Schaft Creek. Large, high-head tailings pump station required at start of operations. Gravity drainage of tailings pipeline requires a large dump pond at low point of pipeline. Bridge crossing of Schaft Creek necessary.		
	Geo-Hazards	Moderate	Moderate	Moderate	Very High	High		
	Other	Possibility of Karst formations underlying southeast portion of facility	Possibility of Karst formations underlying southeast portion of facility	Possibility of Karst formations underlying southeast portion of facility	-	-		

- 1. Starter embankment constructed as a full section water retaining dam with upstream and downstream slopes at 2:1.
- 2. Ultimate embankment built using centreline construction with downstream slope at 2.5.1, excludes starter embankment.

 3. Storage Efficiency is the ratio of stored tailings to the required embankment fill volume.
- 4. Distance along a haul road from the rim of the pit to the centroid of the main embankment.
- 5. Costs quoted for each option assume embankment construction undertaken with the most cost effective materials, i.e. A, A1, and Aa northern embankments with cyclone sand.



Note:

1. Figure taken from 'Schaft Creek Project 2006 Hydrology Baseline Report', prepared by Rescan Tahltan Environmental Consultants for Copper Fox Metals Inc. in March 2007.

SCHAFT CREEK PROJECT

TAILINGS STORAGE FACILITY **GENERAL OPTIONS**

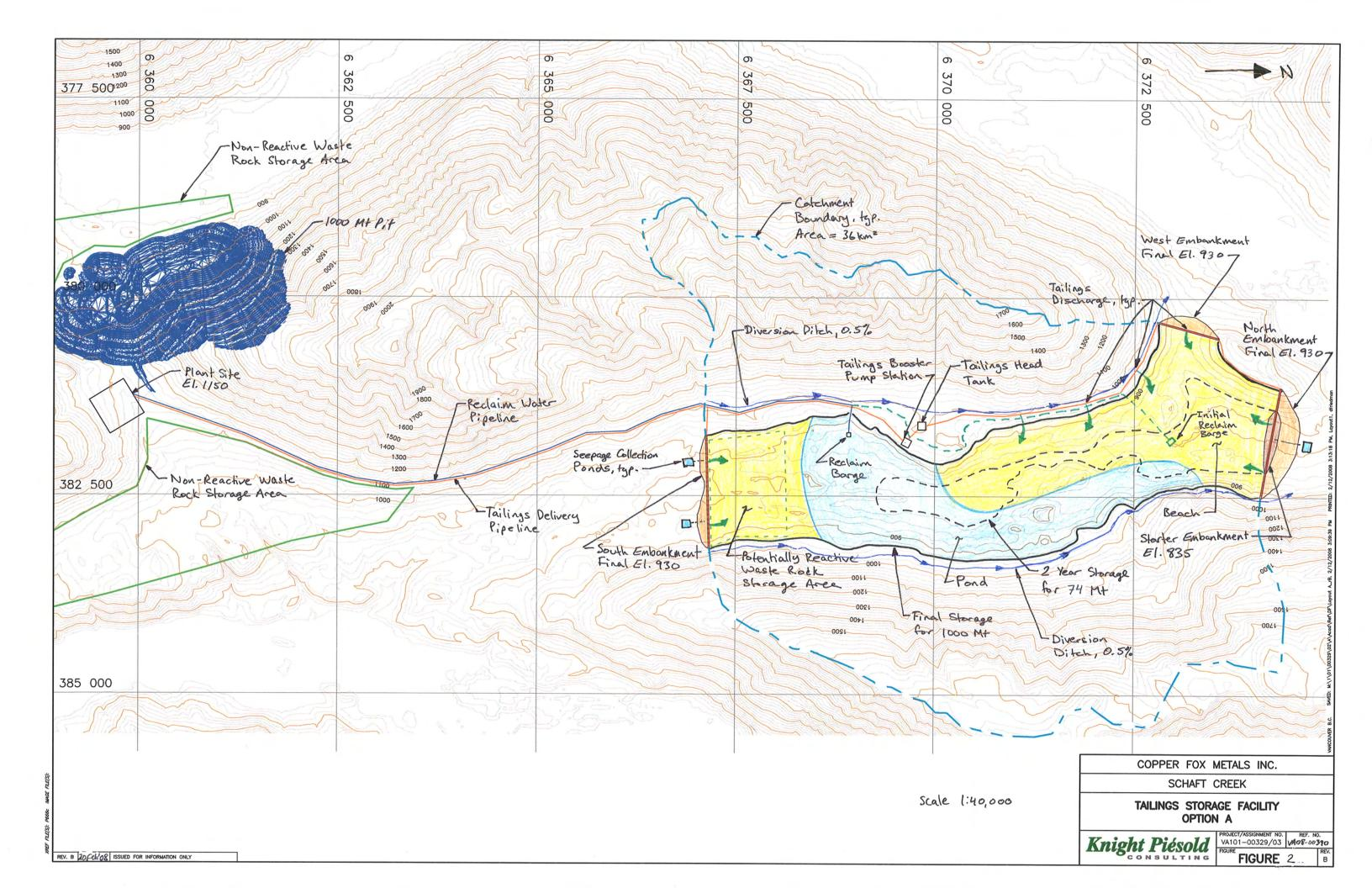
Knight Piésold CONSULTING

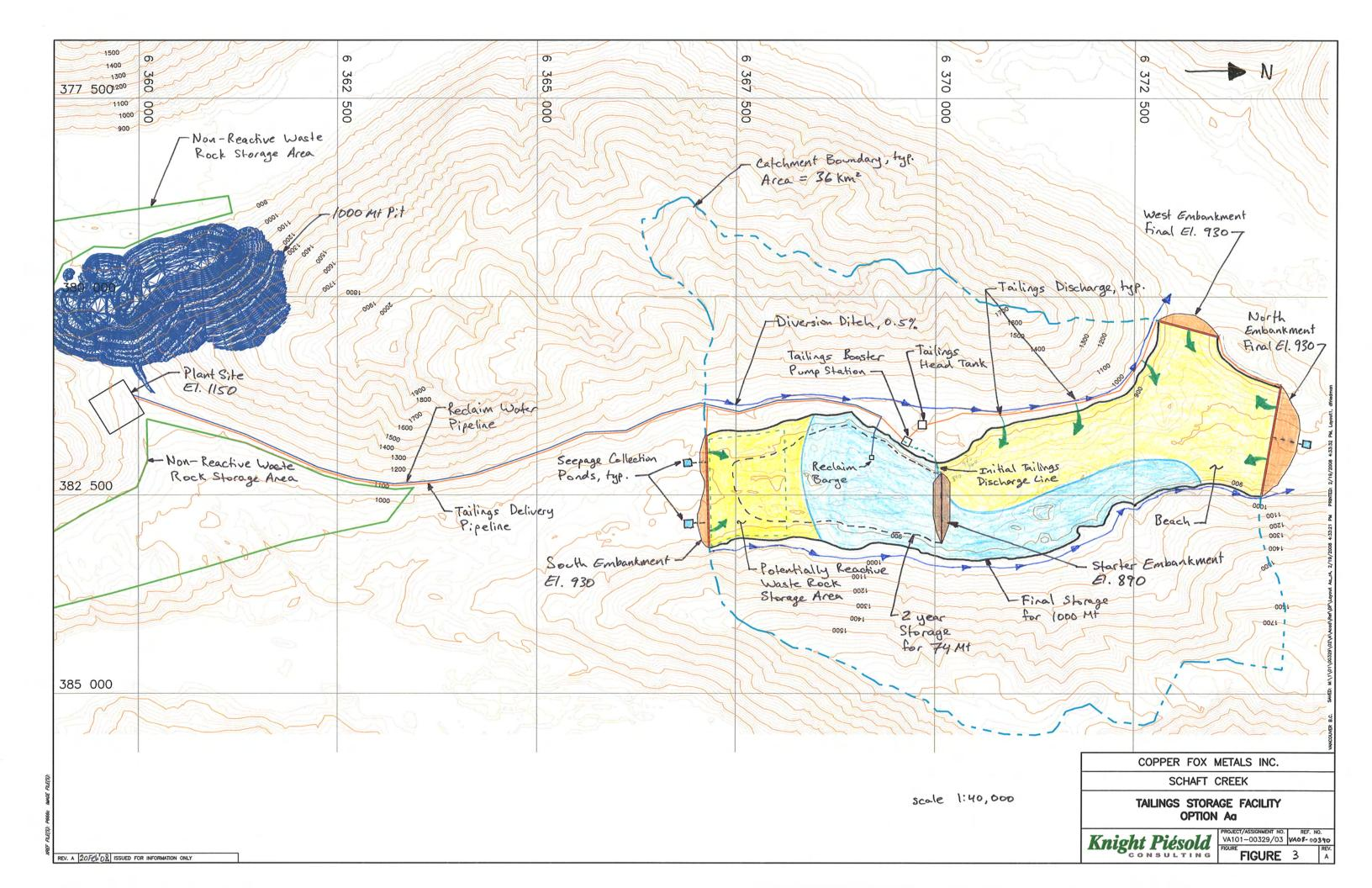
PROJECT / ASSIGNMENT NO VA101-00329/03

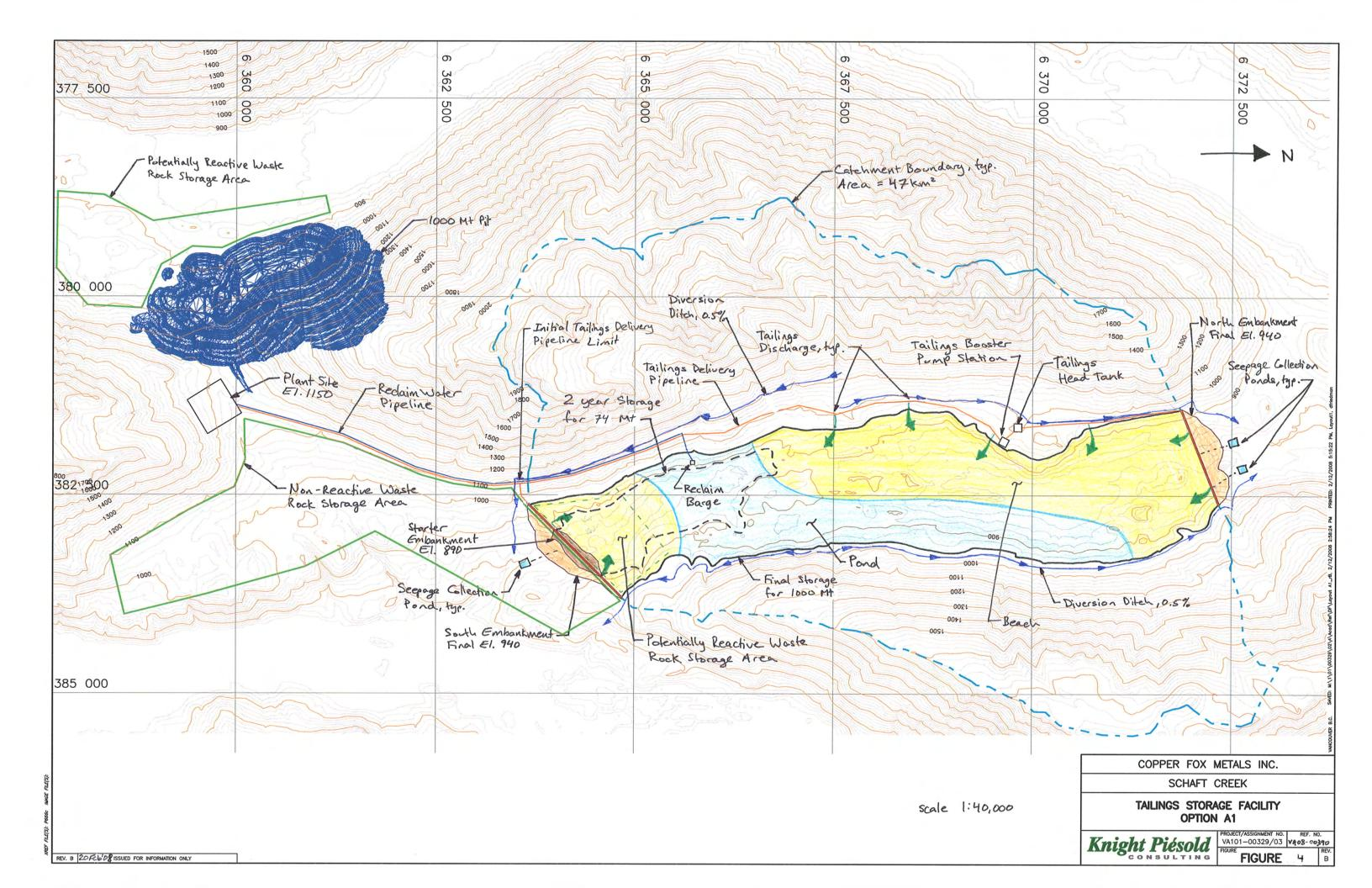
VA08-00390

FIGURE 1

REV 0







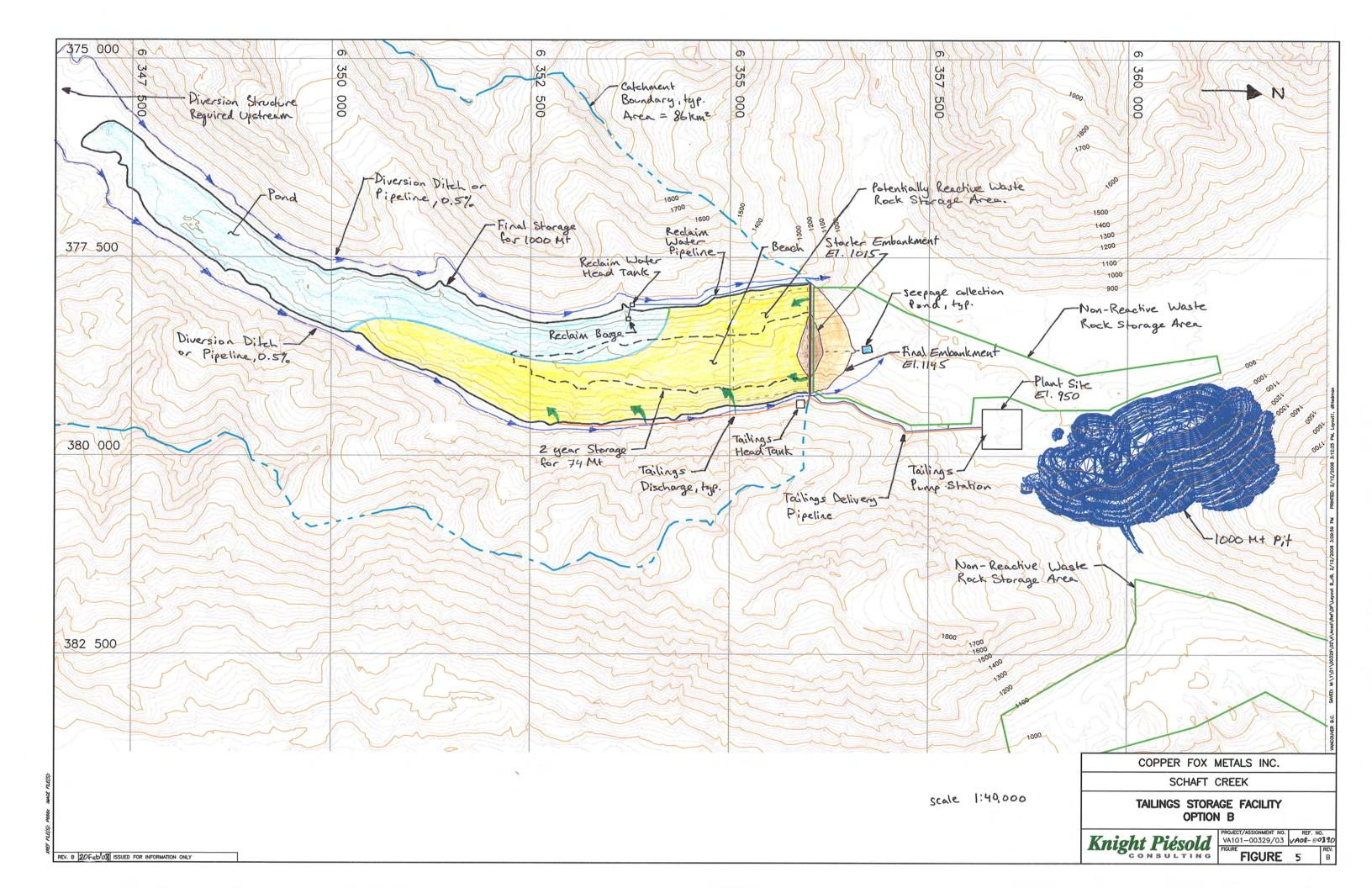


FIGURE 6